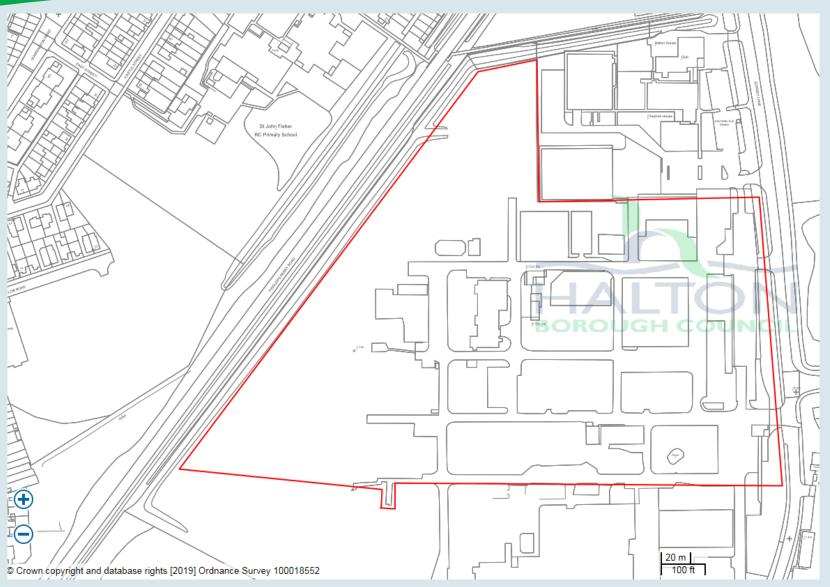


Development Control Committee 5th August 2019





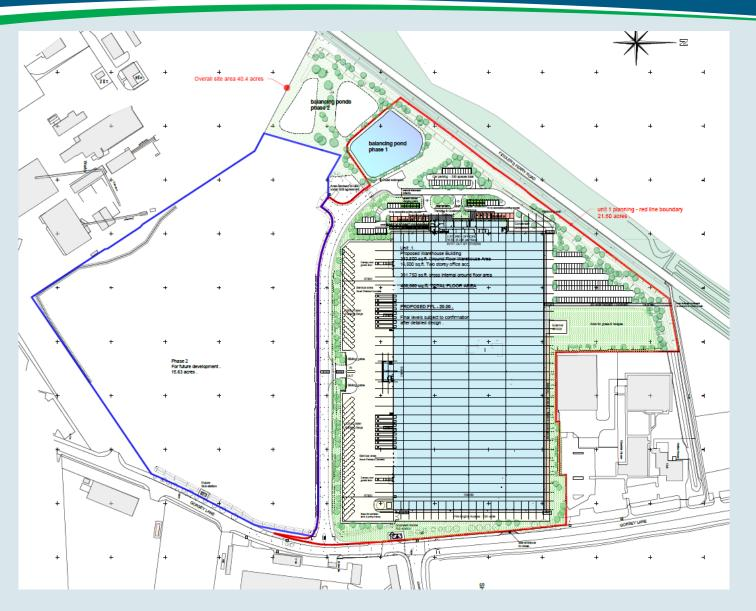


Application Number: 19/00240/FUL

Plan IA: Location Plan








Application Number: 19/00240/FUL

Plan IB: Site Layout Plan

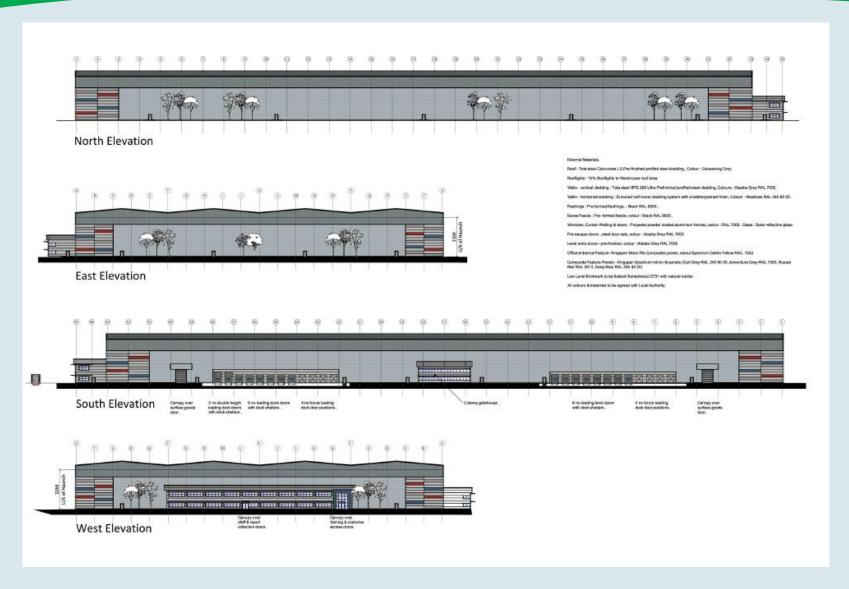








Development Control Committee





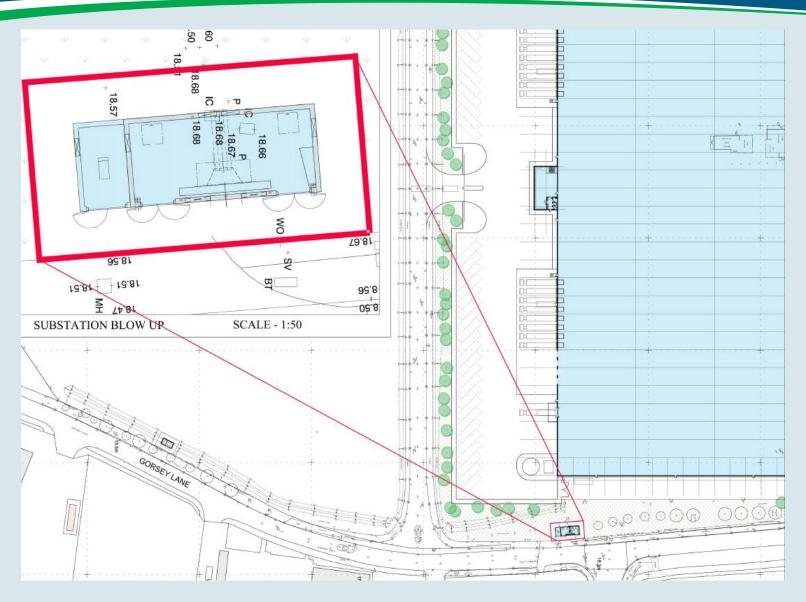




Application Number: 19/00240/FUL

Plan IE: Office Floor Plan

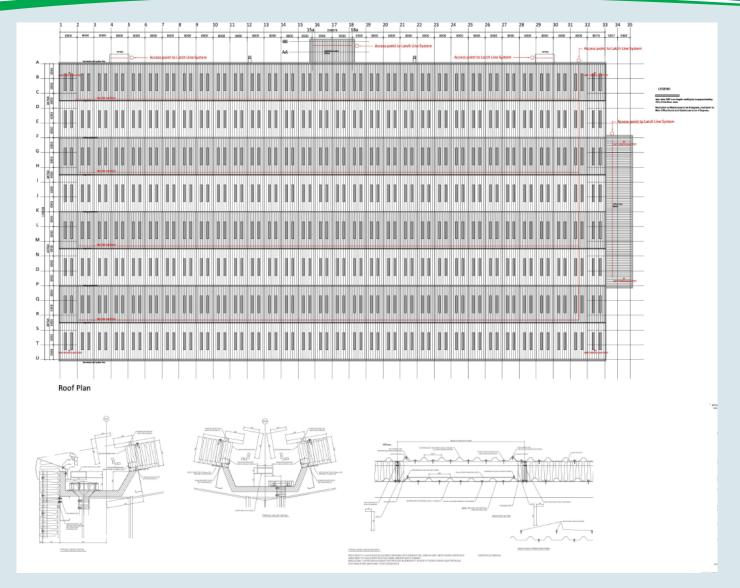




Application Number: 19/00240/FUL

Plan IF: Substation Plan

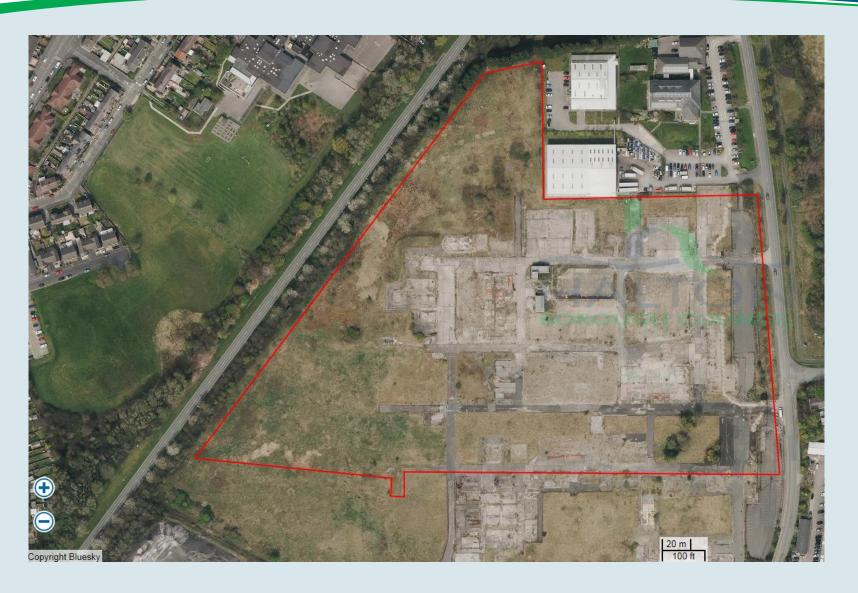




Plan IG: Unit I Floor Plan Elevations & Roof Plan



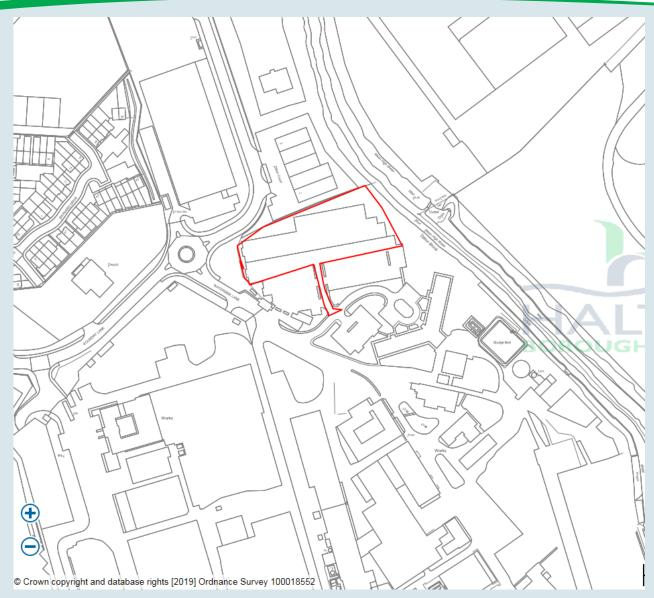




Application Number: 19/00240/FUL

Plan IH: Aerial Photograph





Application Number: 19/00261/FUL

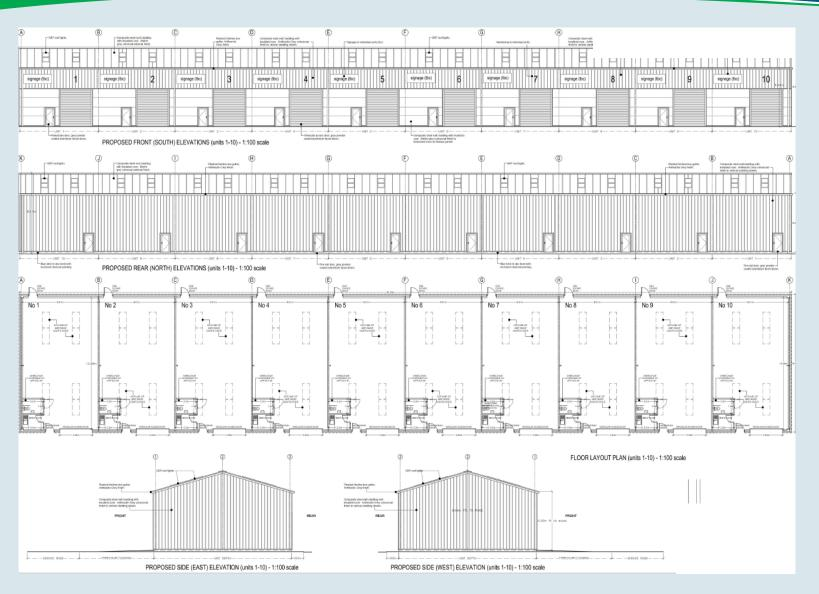
Plan 2A: Location Plan





Plan 2B : Site Layout Plan





Application Number: 19/00261/FUL

Plan 2C : Floor Layout Plan & Elevations






Application Number: 19/00261/FUL

Plan 2D : Landscape Plan





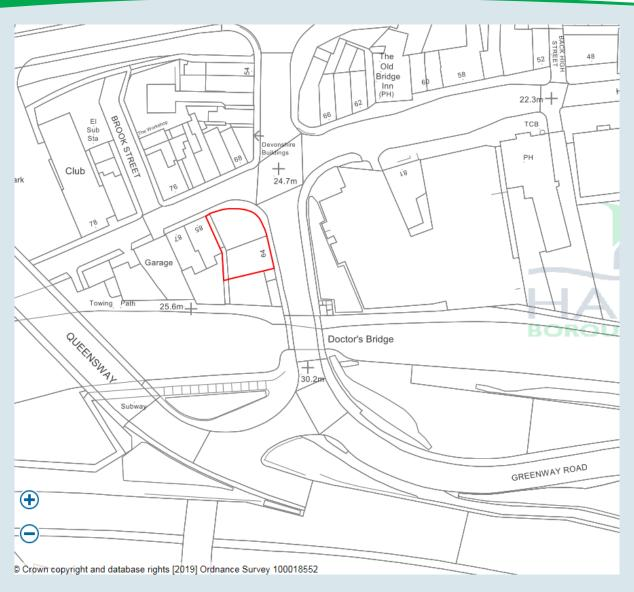


Application Number: 19/00261/FUL

Plan 2E: Aerial Photograph







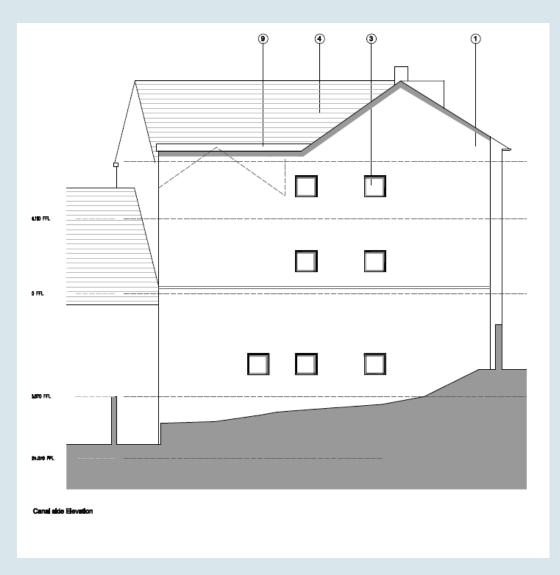
Plan 3A: Location Plan





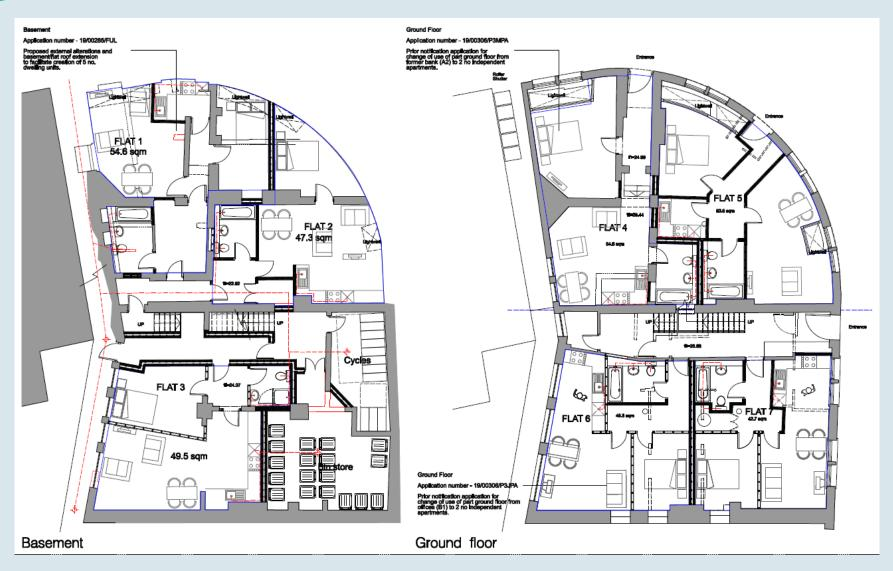
Plan 3B: High St & Rear Elevation Plan





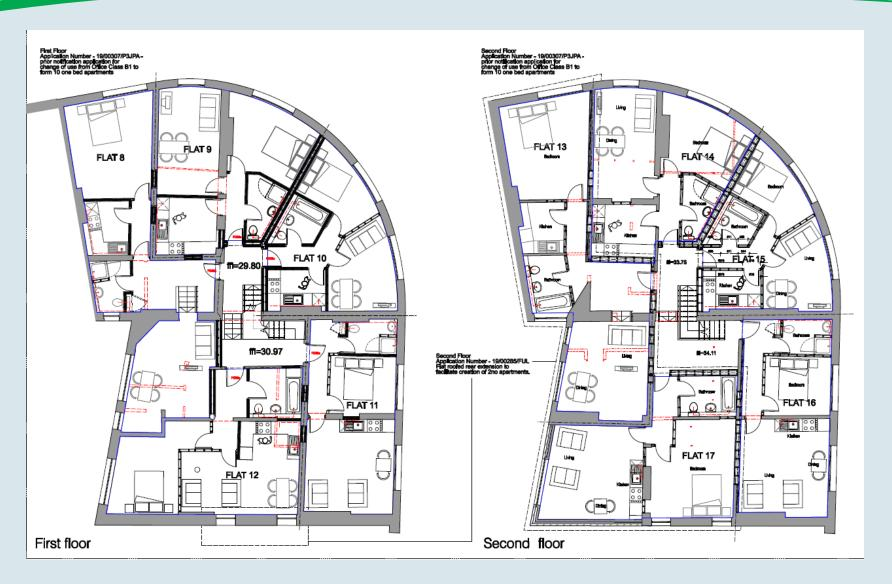






Plan 3D : Proposed Basement & Ground Floor Plan





Application Number: 19/00285/FUL, 19/00306/P3MPA, 19/00307/P3JPA &







Application Number: 19/00285/FUL, 19/00306/P3MPA, 19/00307/P3JPA & 19/00309/P3JPA

Plan 3F: Proposed Spur Road Elevation Plan





